RESOURCES AND DEVELOPMENT COMMITTEE Leadership Meeting with the Division of Natural Resources, Department of Minerals, Office of the President & Vice-President, and Peabody Western Coal Company

Tuesday, November 29, 2022 9:00 a.m.

AGENDA

- **PRESIDING**: Hon. Rickie Nez, *Chairperson* Hon. Thomas Walker, Jr., *Vice-Chairperson*
- LOCATION: Mesa Central Warehouse (See Maps) 20 Miles to the West of Kayenta on Highway 60 Navajo Nation, Arizona

1. Welcome; Roll Call; Invocation; and Introduction

[] Rickie Nez (C)	[] Thomas Walker, Jr. (VC)	[] Kee Allen Begay, Jr.
[] Herman M. Daniels, Jr.	[] Mark A. Freeland	[] Wilson C. Stewart, Jr.

2. **Purpose of the Leadership Meeting:** The Resources and Development Committee will be conducting an in-person leadership meeting with the Division of Natural Resources, Department of Minerals, Office of the President & Vice-President, and Peabody Western Coal Company to conduct a Reclamation site tour of the Black Mesa and Kayenta Mines.

3. Presentation/Discussion:

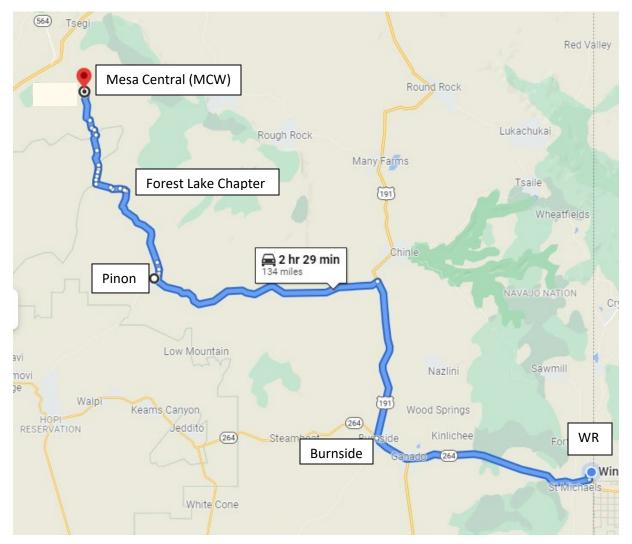
- a. Briefing on the Reclamation and Demolition Activities by Peabody Western Coal Company and Department of Minerals.
- b. Depart Mesa Central Warehouse to Conduct the Reclamation Site Tour of Black Mesa and Kayenta Mines.
- c. Lunch (Provided by Peabody Western Coal Company)
- d. Discussion on the Reclamation Site Tour of Black Mesa and Kayenta Mines.

4. Questions/Recommendations/Follow-Ups

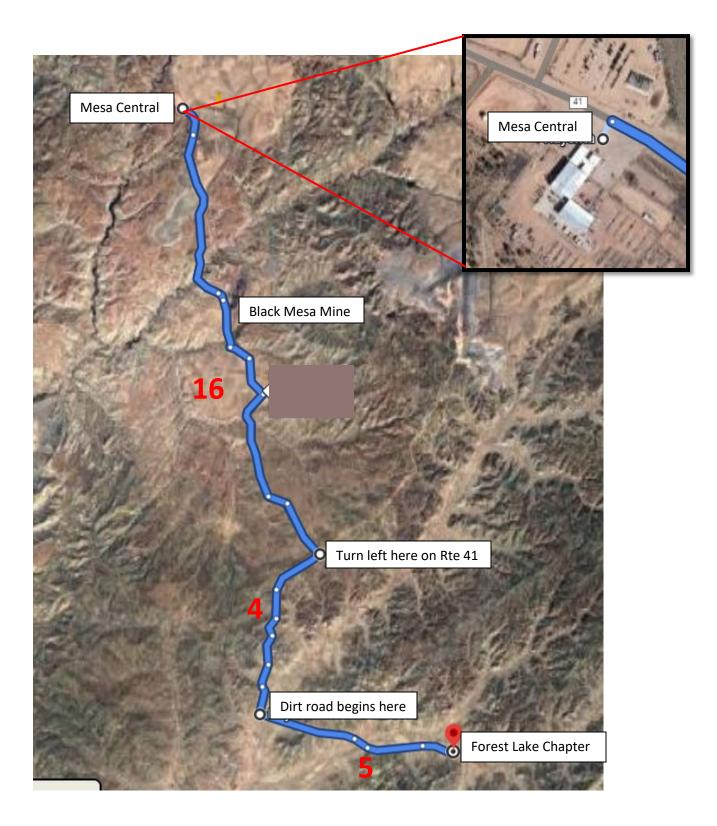
5. Conclusion of Meeting and Adjournment

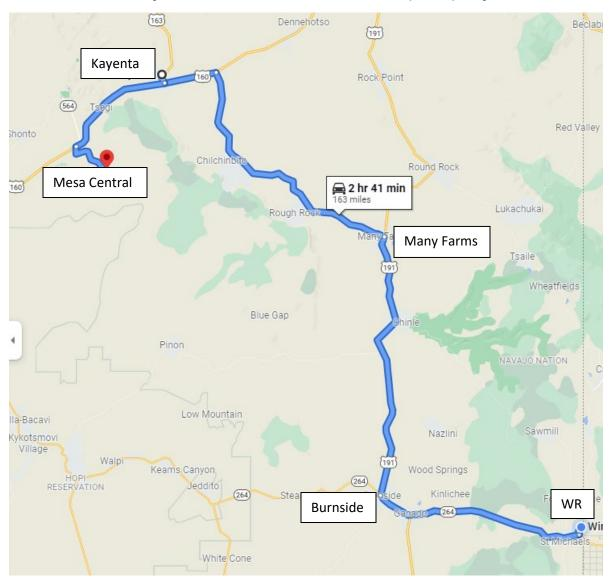
TRAVEL DIRECTIONS

Window Rock – Pinon – Mesa Central (MCW)/Kayenta Mine



- 1. Travel West on Hwy 264 to Burnside (34 miles)
- 2. Merge onto Hwy 191 toward Chinle (25 miles)
- 3. Turn left on Indian Route 4 to Pinon (37 miles)
- 4. Turn right on BIA 41 (Navajo Service Route 41) to **Forest Lakes Chapter** (21 miles) (*see map below for directions from Forest Lake Chapter to Mesa Central Warehouse)





Window Rock – Kayenta – Mesa Central Warehouse (MCW)/Kayenta Mine

- 1. Travel West on Hwy 264 to Burnside (34 miles)
- 2. Merge onto Hwy 191 (US191-S) to Many Farms (46 miles)
- 3. Turn left on Navajo Route 59 (61 miles)
- 4. Turn left on US 160-E (8 miles) toward Kayenta
- 5. Continue through Kayenta to the west on US-160-E (20 miles)
- 6. Turn left onto Navajo Service Route 41
 *(See below for map from Shonto/Hog Haven to Mesa Central Warehouse)

